DERBYSHIRE COUNTY COUNCIL ORDER TEMPORARY FOOTPATH CLOSURE PUBLIC FOOTPATH NO. 7 (PART) &

NO.12 (PART) LONG EATON

WHEN: 24th August 2024 to 7th February 2025.

WHERE: Close Footpath No.7 from SK504329 to

where it meets footpath No.12. Close footpath No.12 from where it meets footpath

No.7 to SK507325.

REASON: To facilitate public safety during

construction of a new pipeline.

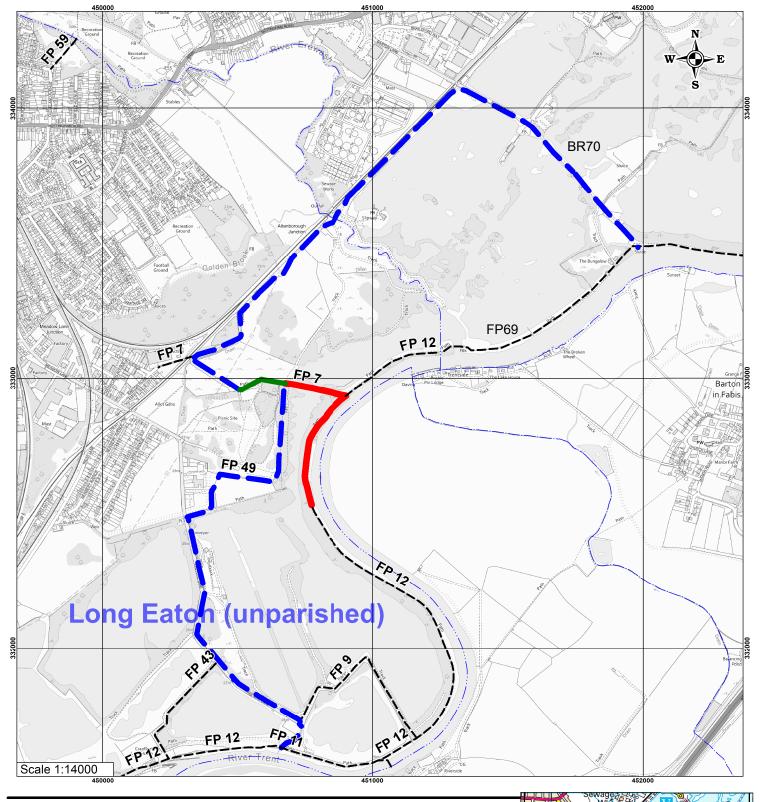
ALTERNATIVE ROUTE: From the River Trent South of the closure travel North along footpath No.11 then Northwest along footpath No.49. When footpath No.49 meets footpath No.7 travel West for approximately 205 meters and then take the unnumbered path travelling Northeast. When you reach Barton Lane turn right and this will join Beeston Bridleway No.70. This Bridleway will re-join the Trent Valley Way on the Nottingham side of the closure. Vice Versa from the North.

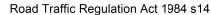
Access will be maintained, whenever reasonably possible, on the affected length of footpath. The footpath will re-open as soon as the work is finished. This may be earlier than advertised.

Derbyshire County Council apologises for any inconvenience caused while work takes place. Anyone needing further information should ring Call Derbyshire 01629 533190.

The County Council has made an Order under Section 14 of the Road Traffic Regulation Act 1984 (as amended) to prohibit its use by traffic.

Chris Henning, Executive Director – Place, County Hall, MATLOCK DE4 3AG.





TEMPORARY CLOSURE

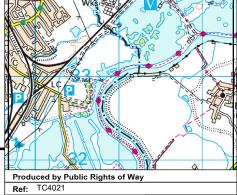
LONG EATON FOOTPATH NO.7 (PART) & 12 (PART)

PATH CLOSED MARSHALLED CLOSED FOOTPATH **ALTERNATIVE ROUTE**

COUNTY **BOUNDARY**



Executive Director - Place Derbyshire County Council County Hall Matlock DE4 3AG



© Crown copyright and database rights 2023. Ordnance Survey AC0000805472. You are not permitted to copy, sub-licence, distribute or sell any of this data to third parties in any form.

